Specified Area Rates Information

Contents

Waterside Canals	3
Port Mandurah Canals	5
Mandurah Quay Canals	8
Port Bouvard – Northport Canals	10
Mariners Cove	12
Port Bouvard – Eastport Canals	14
Mandurah Ocean Marina	16

Section 6.37 of the *Local Government Act 1995* (Act) allows for a local government to apply Specified Area Rates (SAR) on rateable land within a portion of its district for the purpose of meeting the cost of the provision for a specific service if the local government considers that the ratepayers or residents within that area have or will benefit, or have or will have access, or have or will contribute to the need for the service.

The local government requirements of a SAR are that:

- the local government is to use the money for the purpose for which the rate is imposed in the financial year in which the rate is imposed; or
- to place it in a reserve account established under section 6.11 of the Act for that purpose.
- the local government may only use the money raised to meet the cost of providing
 the specific work, service or facility for which the rate was imposed; or to repay
 money borrowed to meet the cost of the specific work, service or facility and interest
 on that money.

Waterside Canals

Name	Waterside Canals
Purpose	The purpose of the rate is for owners to make a reasonable contribution toward maintaining and managing the canals in accordance with the Artificial Waterways Policy – Canals and Core Management Group. The defined area has been identified within the Government Gazette published 23 June 1995 as Schedule B in the City of Mandurah (Specified Area) Order No.1
	The City contributes to the SAR proportionally according to the length of walling abutting public open space and bridge crossings. The City makes a 45% contribution to maintenance costs as some areas in the waterways are under the City's direct control and are public areas or attributes to public use of the waterway. There is 14.99% of the area of the Waterside canals that are under the City's direct control and the total percentage of costs attributable to public use (boat ramp) at Leslie Street equates to 30% (the reason why there is a 30% contribution by the City is because of the location of the boat ramp which is located within the subdivision).
	Note: That the City funds 100% of the maintenance of the emergency access ways.
Type of expenditure incurred annually	Canal water quality testing Canal management fee Canal hydrographic survey costs Litter control Dredging (if required)
Amount of annual Budget Expenditure	The following are the SAR contribution annual expenditure costs (55% of total cost): Canal water quality testing approximately \$467 Canal management fee approximately \$1,100 Canal hydro surveying costs (entire estate) approximately \$4,950 (every two years) Litter control and pick up \$275
	Note: There is no provision for funds to be transferred to reserve for future dredging. If dredging is required, the expenses will be paid up front by the City and then it will be expected to be repaid from the reserve balance. The minimum amount required to remain in the reserve for the dredging provision is \$50,000. Once the reserve is at the minimum, the SAR will be required to be raised on an annual basis to meet the annual operating expenses outlined above.
Other work required in greater than 12 months	City will undertake its own works to repair canal walls in public open space and maintain the road and bridges network within the estate. All owners are required to maintain their canal wall.

Area of works (include a marked map of where work is carried out)	Levied on all canal frontage properties located within the defined area. Blackwood Rair Gardens Blackwood Reserve R 39886 R 39886 R 40274 R 4027
City Contact	Manager Marina & Waterways – waterways management including canal wall enquiries
Advisory Group/Residents Association Contact	Waterside Advisory Group

	2020/21	2021/22	2022/23	2023/24 (Budget)	2024/25 (Budget)
Actual SAR Revenue Collected	\$0	\$0	\$0	\$0	0
Actual City Contribution	\$2,898	\$2,067	\$2,127	\$5,513	\$2,408
Actual SAR Expenditure Incurred	\$3,543	\$2,526	\$2,601	\$6,738	\$2,942
Interest Earned	\$769	\$512	\$2,437	\$2,662	\$2,662
Transfer to Reserve	\$17,227	(\$2,014)	(\$164)	(\$5,242)	(2,942)
Balance in Reserve at FY end	\$118,986	\$116,972	\$116,808	\$111,730	\$111,450

Port Mandurah Canals

Name	Port Mandurah Canals
Purpose	For owners to make a reasonable contribution toward maintaining and managing the canals in accordance with the Artificial Waterways Policy – Canals and Core Management Group. Landowners are responsible for the canal wall replacement on their land. The annual SAR expenditure are the activities outlined in the Deed of Agreement and include litter control, hydrographic survey, water quality monitoring, canal management fees and funds transferred to the dredging reserve for Port Mandurah.
	The City contributes to the SAR proportionally according to the length of walling abutting public open space and bridge crossings. The City makes a 41% contribution to maintenance costs as some areas in the waterways are under the City's direct control and are public areas or attributes to public use of the waterway. There is 10.94% of the area of the Port Mandurah canals that are under the City's direct control and the total percentage of costs attributable to public use equates to 30% (which was derived from continuing use of the waterway by the ferry companies and in support of the tourism benefit).
Type of expenditure incurred annually	Canal water quality testing Canal management fee Canal hydro surveying cost Administration costs to Port Mandurah Residents Association Litter/debris clean up Transfer to reserve for dredging - Dredging is required when as constructed depths, tolerance exceeds 500mm of the constructed design limits (1.7 Cd) which was set by WAPC as a condition of approval of the subdivision.
Amount of Expenditure incurred annually	The following are the SAR contribution annual expenditure costs (59% of total cost): Canal water quality testing approximately \$1,770 Canal management fee approximately \$2,360 Canal hydro surveying costs approximately \$1,770-\$5,310 (varies) Residents Association Administration costs – 100% of the cost (the City will not contribute to this cost for the public areas or public use of waterways \$6,000 (\$1,500 per qtr.) – based on actual costs and expenditure incurred Litter/debris clean up \$1,770-\$2,360 Transfer to reserve for dredging \$64,900 (total amount \$110,000 p/yr, to be determined each year and this amount may change depending on the agreed contribution with PMWAG) If dredging is required, the cost will vary based on the sand volumes and the methodology used.
Other work required in greater than 12 months	Dredging is required when as constructed depths, tolerance exceeds 500mm of the constructed design limits (1.7 Cd) which was set by WAPC as a condition of approval of the subdivision.

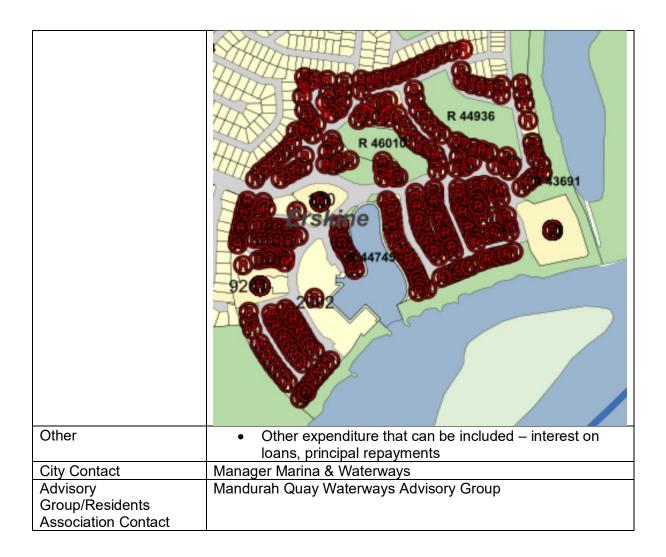
City will undertake its own works to repair canal walls in public open space and maintain the road and bridges network within the estate. All owners are required to maintain their canal wall. Levied on all canal frontage properties located within the Area of works (include a defined area of Port Mandurah Canals. marked map of where work is carried out) Samphire Point lls City Contact Manager Marina & Waterways Port Mandurah Waterways Advisory Group Advisory Group/Residents Association Contact

	2020/21	2021/22	2022/23	2023/24 (Budget)	2024/25 (Budget)
Actual SAR Revenue Collected	\$78,696	\$79,472	\$79,551	\$80,840	\$80,840
Actual City Contribution	\$5,414	\$194,394	\$4,708	\$9,840	\$8,200
Actual SAR Expenditure Incurred	\$11,791	\$283,738	\$10,774	\$18,160	\$17,800
Interest Earned	\$2,687	\$929	\$5,987	\$6,622	\$6,22
Transfer to Reserve	\$69,592	(\$203,337)	\$74,763	\$62,680	\$63,040

Balance in	\$415,584	\$212,247	\$287,010	\$345,685	\$419,352
Reserve at FY					
end					

Mandurah Quay Canals

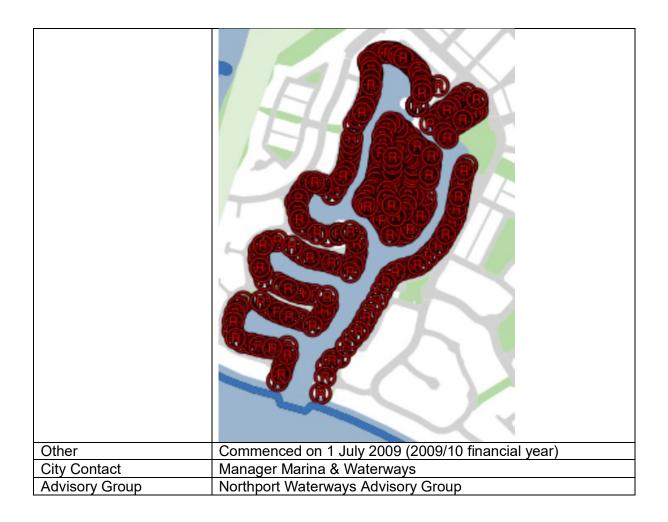
Name	
	Mandurah Quay Canals
Purpose	To ensure the maintenance of the marina (i.e. water body and
	walls) and is levied to cover the life cycle expenses of the
	marina.
	The specified area rate was negotiated and introduced at the
	time of handover for management of Mandurah Quay by the
	City.
	The specified area rate includes the Marina wall replacement at the end of its useful life.
Type of expenditure	Marina water quality testing
incurred annually	Marina management fee
	Marina hydro surveying costs
	Litter control
	Minor maintenance of the walls (including header course
	blocks)
	There is a requirement to transfer funds to reserve for the
	Marina wall major maintenance and replacement.
Amount of Expenditure	The following are the SAR contribution annual expenditure
incurred annually	costs:
-	Marina water quality testing approximately \$1,000
	Marina management fee approximately \$1,000
	Marina hydro surveying costs approximately \$3,000 (varies)
	Litter \$2,000
	Transfer to reserve for Marina wall replacement - (estimated
	total cost \$4million over the expected remaining 30 years as at
	1 July 2022) \$26,666.
	From 1 July 2022, the City will impose a charge for the transfer
	to reserve for the Marina wall replacement.
	Note: The City currently does not charge the SAR for dredging
	because the City dredges the entrance as part of its beach
	renourishment works. This could change due to altered
	hydrodynamics.
	The City does not maintain the boat ramp or jetties as this is
	the responsibility of the person/entity who holds the licence
	granted by the Department of Transport.
Amount of other work	The SAR was established to include the replacement of walling
expenditure and year of	and associated infrastructure as well as any other major
work required (major	maintenance requirements.
works/replacement)	Note: The City funds (not funded by the SAR) the maintenance
	of the pavement, garden beds and lighting on the PAW.
Area of works (include a	Levied on all properties within the Mandurah Quay sub-division.
marked map of where	
work is carried out)	



	2020/21	2021/22	2022/23	2023/24	2024/25
				(Budget)	(Budget)
Actual SAR	\$15,671	\$15,953	\$15,983	\$33,861	\$33,861
Revenue Collected					
Actual City	\$0	\$0	\$0	\$0	\$0
Contribution					
Actual SAR	\$7,214	\$3,955	\$4,114	\$7,000	\$7,000
Expenditure					
Incurred					
Interest Earned	\$1,354	\$973	\$4,990	\$5,581	\$5,581
Transfer to	\$9,811	\$12,971	\$16,859	\$26,861	\$26,861
Reserve					
Balance in Reserve	\$209,361	\$222,331	\$239,190	\$261,062	\$299,097
at FY end					

Port Bouvard – Northport Canals

Name	Port Bouvard – Northport Canals
Purpose	To recoup the costs of litter removal from the canal waterbody together with the costs of water quality testing, management, surveying and minor maintenance. The purpose is in the Deed of Agreement and is the same for every canal group except Port Mandurah and Mandurah Quays Canals.
	The City contributes to the SAR proportionally according to the length of walling abutting public open space. The City makes a 10% contribution to maintenance costs as some areas in the waterways are under the City's direct control and are public areas or attributes to public use of the waterway.
	In relation to the beach cleaning, the City will pay a 50% contribution which is based on the community beach that all residents can access.
Type of expenditure incurred annually	Canal water quality testing Canal management fee Canal hydro surveying costs Litter control Note: There is no dredging required in this SAR
Amount of Expenditure incurred annually	The following are the SAR contribution annual expenditure costs (90% of total cost): Canal water quality testing approximately \$900 Canal management fee approximately \$2,700 Canal hydro surveying costs approximately \$2,700-\$6,300 (varies) Canal cleaning approximately \$8,100
	The following are the SAR contribution annual expenditure costs (10% of total cost):
	Beach cleaning approximately \$1,350
Other work required in greater than 12 months	There is a requirement to hold a minimum amount of \$100,000 for emergency works to keep the canal entrance open with the Dawesville Channel.
	City will undertake its own works to repair canal walls in public open space and maintain the public road and public bridges network within the estate. All owners are required to maintain their canal wall.
Area of works (include a marked map of where work is carried out)	Levied on all canal frontages on the Northport canals.



	2020/21	2021/22	2022/23	2023/24	2024/25
				(Budget)	(Budget)
Actual SAR	\$22,373	\$23,091	\$22,954	\$15,818	\$15,818
Revenue Collected					
Actual City	\$2,336	\$1,372	\$573	\$2,500	\$13,300
Contribution					
Actual SAR	\$21,027	\$12,351	\$5,155	\$22,500	\$11,700
Expenditure					
Incurred					
Interest Earned	\$779	\$576	\$3,186	\$3,363	3,363
Transfer to Reserve	\$2,124	\$11,317	\$20,985	(\$6,682)	4,118
Balance in Reserve at FY end	\$120,423	\$131,740	\$152,725	\$142,830	\$153,524

Mariners Cove

Name	Mariners Cove
Purpose	For owners to make a reasonable contribution toward maintaining and managing the canals in accordance with the Artificial Waterways Policy – Canals and Core Management Group Deed of Agreement sets the purpose.
	The City contributes to the SAR proportionally according to the length of walling abutting public open space and public boat ramp. The City makes a 6% contribution to maintenance costs as some areas in the waterways are under the City's direct control and are public areas or attributes to public use of the waterway.
Type of expenditure incurred annually	Canal water quality testing Canal management fee Canal hydro surveying costs Litter/debris clean up Administration costs to Mariners Cove Residents Association
Amount of Expenditure incurred annually	The following are the SAR contribution annual expenditure costs (94% of total cost): Canal water quality testing approximately \$1,880 Canal management fee approximately \$1,880 Canal hydro surveying costs approximately \$2,820 -\$9,400 (varies) Litter/debris clean up approximately \$470-\$940 All SAR ratepayers will be members of the Mariners Cove Residents Association. Note: There is no dredging required in this SAR
Other work required in greater than 12 months	City will undertake its own works to repair canal walls in public open space and maintain the road and bridges network within the estate. All owners are required to maintain their canal wall.
Amount of other work expenditure and year of work required (major works/replacement)	N/a
Area of works (include a marked map of where work is carried out)	Levied on all canal frontages on the Mariner Cove canals R 48096 2000 R 50221 Walbangs Park (1967) R 50414 R 50414 R 46257
Other	Commenced on 1 July 2009 (2009/10 financial year)
City Contact Advisory Group/Residents Association Contact	Manager Marina & Waterways Mariners Cove Waterways Advisory Group

	2020/21	2021/22	2022/23	2023/24 (Budget)	2024/25 (Budget)
Actual SAR Revenue Collected	\$4	\$0	\$0	\$11,467	\$7,656
Actual City Contribution	\$445	\$356	\$360	\$669	\$489
Actual SAR Expenditure Incurred	\$6,969	\$5,572	\$5,648	\$13,476	\$7,656
Interest Earned	\$103	\$45	\$100	\$121	\$121
Transfer to Reserve	(\$6,862)	(\$5,526)	(\$5,548)	(\$1,940)	0
Balance in Reserve at FY end	\$15,857	\$10,331	\$4,783	\$2,743	\$2,964

Port Bouvard – Eastport Canals

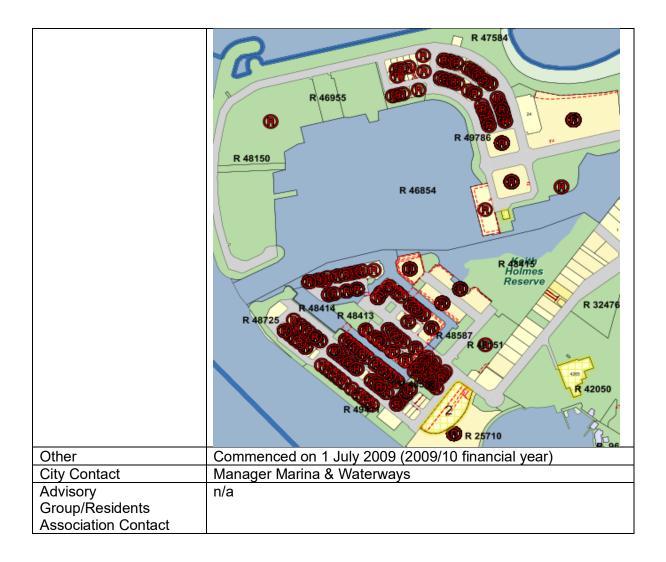
Name	Port Bouvard – Eastport Canals			
Purpose	To recoup the costs of litter removal from the canal waterbody			
i dipose	together with the costs of water quality testing, management,			
	surveying and minor maintenance.			
	The City contains to the CAD man with a live of			
	The City contributes to the SAR proportionally according to			
	length of walling abutting public open space and bridge			
	crossings. The City makes a 2.5% contribution to maintenance			
	costs as some areas in the waterways are under the City's			
	direct control and are public areas or attributes to public use of			
	the waterway.			
Type of expenditure	Canal water quality testing			
incurred annually	Canal management fee			
	Canal hydro surveying costs			
	Litter control			
Amount of Expenditure	The following are the SAR contribution annual expenditure			
incurred annually	costs (97.5% of total cost):			
,	Canal water quality testing approximately \$1,950			
	Canal management fee approximately \$1,950			
	Canal hydro surveying costs approximately \$3,000-\$10,000			
	(varies)			
	Litter \$1,000, varies from year to year			
Other work required in	City will undertake its own works to repair canal walls in public			
greater than 12 months	open space and maintain the road and bridges network within			
greater than 12 mentile	the estate. All owners are required to maintain their canal wall.			
	Note: The dredging will be the responsibility of the State			
	Government.			
Area of works (include a	Levied on all canal frontages on the Eastport canals.			
marked map of where	Levied on all carial frontages on the Lastport carials.			
work is carried out)	400/70/10			
work is carried out)				
	R 50242			
	R 50242			
	R 45109 R 48031			
	R 45109 R 48031			
	R 45109 R 48031			
	R 48031 R 39788			
	R 45109 R 48031			
	R 48031 R 39788			
	R 48031 R 39788			
	R 48031 R 39788			
	R 48031 R 39788			
	R 48031 R 48031 R 47746			
	R 48031 R 39788			
	R 48031 R 39788 R 47746			
Other City Contact	R 48031 R 48031 R 47746			

Advi	sory	Eastport Waterways Advisory Group
Grou	ıp/Residents	
Asso	ciation Contact	

	2020/21	2021/22	2022/23	2023/24 (Budget)	2024/25 (Budget)
Actual SAR Revenue Collected	\$12,841	\$12,943	\$13,210	\$13,889	\$13,889
Actual City Contribution	\$132	\$132	\$144	\$334	\$334
Actual SAR Expenditure Incurred	\$5,164	\$5,164	\$5,613	\$13,036	\$13,036
Interest Earned	\$232	\$192	\$1,097	\$1,056	\$1,056
Transfer to Reserve	\$7,909	\$7,972	\$8,694	\$852	\$853
Balance in Reserve at FY end	\$35,919	\$43,891	\$52,585	\$52,307	\$46,246

Mandurah Ocean Marina

Name	Mandurah Ocean Marina
Purpose	To provide for an enhanced maintenance standard and asset replacement costs. The SAR covers the ratepayers contributions towards maintenance and improvements to the revetment wall, cleaning and lighting boardwalk, security, environment monitoring and Marina management.
Type of expenditure incurred annually	Maintaining navigable depths in the entrance, basin and boat ramp (33%) Transfer to reserve for dredging (33%) Maintenance and replacement/improvements to reflection wall along Breakwater Parade (100%) Maintenance and replacement of revetment walls (100%) Maintenance of cleaning and lighting boardwalk (50%) Contribution to security (66%) Maintaining navigational aids (33%) Environmental monitoring (33%) Marina Management (20%) Maintenance of Marina plant and equipment (100%)
Amount of Expenditure incurred annually	Maintenance of Marina plant and equipment (100%) The following are the SAR contribution annual expenditure costs: Maintaining navigable depths in the entrance, basin and boat ramp \$5,000 Transfer to reserve for dredging in the entrance, basin and boat ramp \$10,000 Maintenance to reflection wall along Breakwater Parade \$5,000 For both the reflection wall and revetment walls transfer to reserve - \$137,000 Maintenance and cleaning Boardwalk - \$20,000 Security costs \$21,334 Maintaining navigational aids \$17 Environmental monitoring \$667 Marina Management \$80,981 Maintenance of Marina plant and equipment \$20,000
Other work required in greater than 12 months	Dredging – every 3 years Replacement of reflection wall – every 50 years Replacement of revetment wall – every 50 years All owners are required to maintain their canal wall.
Area of works (include a marked map of where work is carried out)	Levied on all properties within the Mandurah Ocean Marina.



	2020/21	2021/22	2022/23	2023/24 (Budget)	2024/25 (Budget)
Actual SAR Revenue Collected	\$304,476	\$304,173	\$304,820	\$302,146	\$302,146
Actual City Contribution	\$1,156,293	\$1,394,202	\$1,477,586	\$1,755,185	
Actual SAR Expenditure Incurred	\$123,458	\$146,287	\$111,022	\$152,999	\$152,999
Interest Earned	\$2,612	\$2,469	\$16,151	\$17,181	\$17,181
Transfer to Reserve	\$183,634	\$160,354	\$209,949	\$149,147	\$149,147
Balance in Reserve at FY end	\$403,902	\$564,257	\$774,206	\$940,533	\$887,367